

Final Public Scoping Meeting Summary

Project:	Tribal Trail C	onnector Environmental Assessment (EA)
Purpose:	Public Scopin	g
Date Held:	May 30, 2019	
Location:	Teton County	Library Ordway Auditorium, Jackson, WY.
Study Team	Attendees:	
Teton County	7:	Heather Overholser, Amy Ramage, Jazmine Watson,
WYDOT:		Kevin Stogsdill, Carolyn Moore, Nick Hines, Darin Kaufman, Bob
		Hammond
Consultant To	eam:	Randy Bomar, Tim Brugger, Jim Clarke, Kristine MacKinnon
Copies:		

Date, Time, and Location of the Public Scoping Meeting

The public meeting was held on May 30, 2019, from 5:00 p.m. to 7:00 p.m. at the Teton County Library Auditorium, 125 Virginian Lane, Jackson, Wyoming.

Purpose of Public Scoping Meeting

The purpose of the open house is to present information on the project background and history, purpose and need, objectives, issues, and next steps. Another critical aspect of the meeting is to gather input from the public about their issues and concerns. These public comments will help inform the issues to be addressed in the Environmental Assessment being prepared for the project.

Public Scoping Meeting Announcements

Teton County announced the public meeting in the following ways:

- Announcements were printed in the Jackson Hole News & Guide, May 22 & 29, 2019 and the Jackson Hole Daily, May 28-30, 2019.
- An announcement was placed on the project website (<u>www.tribaltrailconnector.com</u>).

Public Scoping Meeting Format

The public meeting was held in an open house format from 5:00 p.m. to 7:00 p.m.

Public Scoping Meeting Summary

During the open house portion of the public meeting, members of the public viewed information that was displayed around the room. Study team members were available throughout the meeting to discuss the project and answer questions. Copies of the boards are also available on project website, www.tribaltrailconnector.com.

Project information displayed around the room included:

- Welcome
- Purpose of Meeting
- Planning Context and History
- Project Charter and Stakeholder Committee
- Community Need: Travel Redundancy
- Community Need: Reduce Vehicle Miles Travelled (VMT)
- Community Need: Reduce Local Trips Through the Y Intersection
- Community Need: Improve Emergency Response
- Community Need: Provide Improved Multi-Modal Connections
- Project Objectives
- Environmental Process
- Alternatives Screening Process
- Major Capital Projects Identified By 2015 ITP
- Related Studies
- Conservation Easements and Land Uses
- Water Resources
- Wildlife
- Tribal Trail Project Decision
- Project Schedule/Next Steps
- What's Next?
- We Want Your Input!
- Thank You

Three (3) traffic handouts were available as handouts and are included in Attachment A. Handouts showed:

- Location of trips in 2016 and 2040 traffic volumes
- Traffic volumes at key locations within the project area in 2016 and 2040 traffic volumes
- Traffic volumes on High School Road in 2016 and 2040 traffic volumes.

Comment sheets were provided to attendees to complete and submit at the public meeting, or commenters could submit by June 24, 2019.

Public Scoping Meeting Attendees

There were 80 people who signed in at the public meeting. Attendees included property owners, home owners, residents, and commuters. Sign-in sheets are included in Attachment B.

Comments Received

A total of 64 comments were submitted either at the public meeting or by the June 24, 2019 deadline. Comments voiced support and opposition for the project. Common concerns included impacts to abundant wildlife in the project area; Study Area is too narrow and needs to include adjacent roads and intersections; whether now is the proper time to build the Connector considering other projects planned for the area; and whether commercial and long-distance traffic will use the connector as a cut-through route.

Comments received are summarized below. The study team used the comments to expand the Frequently Asked Questions page on the Tribal Trail Connector website, <u>www.tribaltrailconnector.com</u>. Copies of all the comment forms and comment emails are also available on the website. Comments provided on meeting exhibits are included in Attachment C.

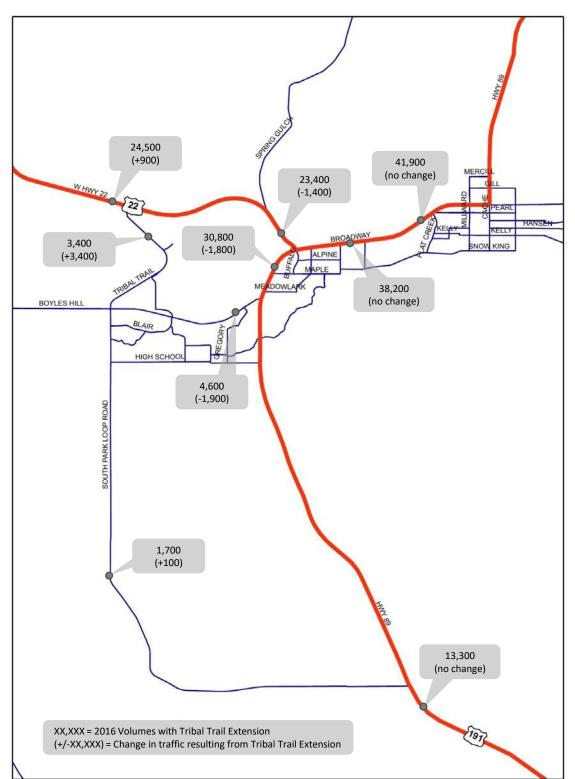
Subject of Comment	Comment
Quality of life	Protect the overall aesthetics of the area.
Natural Resources	 Wildlife in the area present year-round, especially during winter months: elk, deer, moose, waterfowl, trout, fox, and eagles. How will the hydrology of the area be impacted, especially accounting for the water table? Reduce speeds to reduce wildlife collisions. Consider Wildlife underpasses. Wildlife protection must be a priority. Wildlife migration corridor information feels incomplete and not completely accurate.
Public involvement	 Presentation presents the project as a done deal. Didn't address possibility of not constructing the project. The work is appreciated but needs a more balanced information on other options to alleviate the need in the area. Form questions were misleading. Information should be as accurate as possible, as it will influence public opinion.
Support project	 Support for the project remains since it was first introduced to the area. This project has always been a part of the long-term plan. Build it. In support of the project but be mindful of the impacts it could have on adjacent neighborhoods and the multimodal options that the pathways currently provide. A well-designed Tribal Trail Connection will be an asset. Traffic speeds at the Hwy 22/89 are unsafe to pedestrian and bikes. Indian Trails was platted with this road a part of the County and State Transportation Plan

Oppose project	• Should not build more roads as it leads to development and more
	people.
	• This will turn into a high-speed cut-thru for travelers.
	Project impacts outweigh the benefits.
	• This will turn into a short cut for long distance and commercial traffic:
	trucks, tourists, and non-local traffic.
	Feels like the planning process is ignoring comments which do not
	support the connector.
	 Special interest groups are specifically seeking out supporters in favor of the Connector.
Chudre	 This plan is merely shifting the congestion problem, not fixing it. Process lacks monitoring both before and after.
Study	 Needs clearly defined Purpose and Need.
	 Study should address and incorporate improvements to adjacent roads
	and intersections.
	 Connection should incorporate access improvements Indian Springs
	and the Teton Science School.
	 Justification for the project needs to be more concrete.
	• Consider alternate routes to alleviate the needs in the area.
	• Impacts to new/existing schools during pick up and drop off.
	• Has widening of Hwy 22 been studied?
	• Scope is too limited, need to consider Spring Gulch and the high school.
	• Missing high school traffic data in the analysis.
	• Tribal Trails cannot be considered in isolation from Highway 26/89/191
	and Spring Gulch Road
	Concern if proper modeling used.
Neighborhood	Modern navigation systems will direct people through what is
impacts	supposed to be a local connector road.
-	• Should restrict trucks form using the connector.
	• The traffic suggested traffic pattern would degrade the rural character of
	the area.
	 The Connector would create the need for noise barriers and privacy fences.
Design	
Design	 This project would not alleviate summer back up. Design should prohibit large trucks. Only allow START and school
elements	busses.
	 Speed limit of Connector should be kept low.
	 Include traffic calming measure (speed humps, stop signs, low speed
	limits)
	 How will this ensure this remains a connector and not turn into a
	bypass.
	• Speeds should be enforced by ticketing cameras.
	• What about a round-a-bouts along the Connector or stop signs at each
	intersection.
Water resources	Project location in the 100-year floodplain need to be included.
Project Cost	This project's anticipated cost is too high compared to other project
,	estimates.
Bike/pedestrian	• Are there any ideas on the management of e-bike growth?
facilities	
	Children safety and young families
Safety	 Children safety and young families Proximity of road to homes in Indian Trails is too close.
	 Children playing in the neighborhoods, more traffic puts them at a
	higher risk.
	inglici flor.

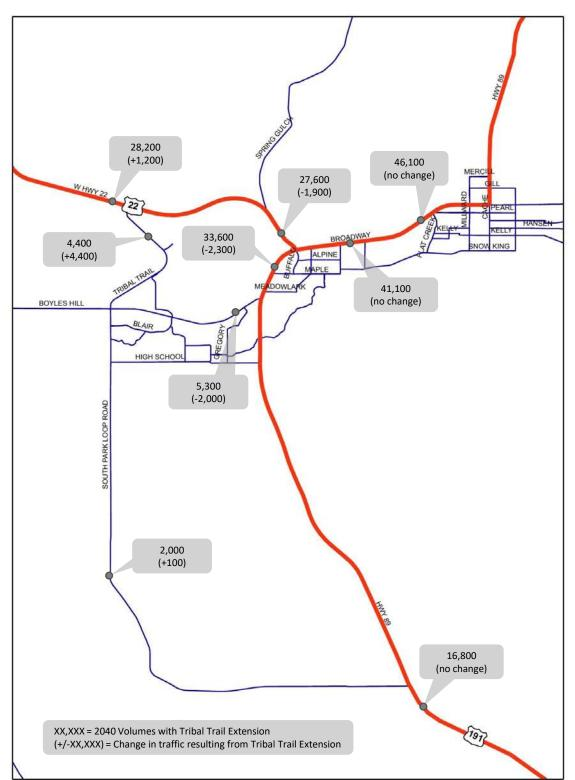
FINAL Public Scoping Meeting Summary— Tribal Trail Connector EA Page 5 of 5

START	Expand START services, especially in winter.
Timing	 Why now? Study is too rushed to have completed in a summer. Wait to see how the expansion of HWY 22 impacts traffic and congestions before building the Connector. Expand Hwy 22 before you build new roads in neighborhoods. Wait and see if the new Y connector design will alleviate congestion.
Emergency Services	 Disagree this is needed for emergency vehicle egress. They often open the gates for access. If emergency access is the issue what about other options aside from building the Connector. Perhaps expand the bike trail? Fire response often stuck in traffic, this will help their response time.

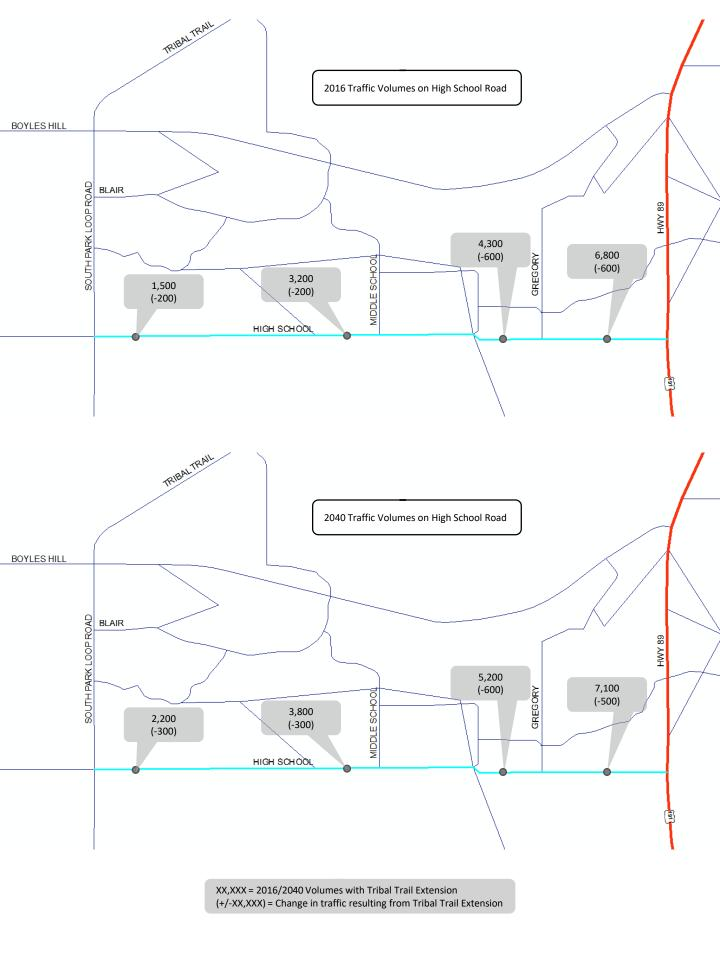
Attachment A Traffic Handouts

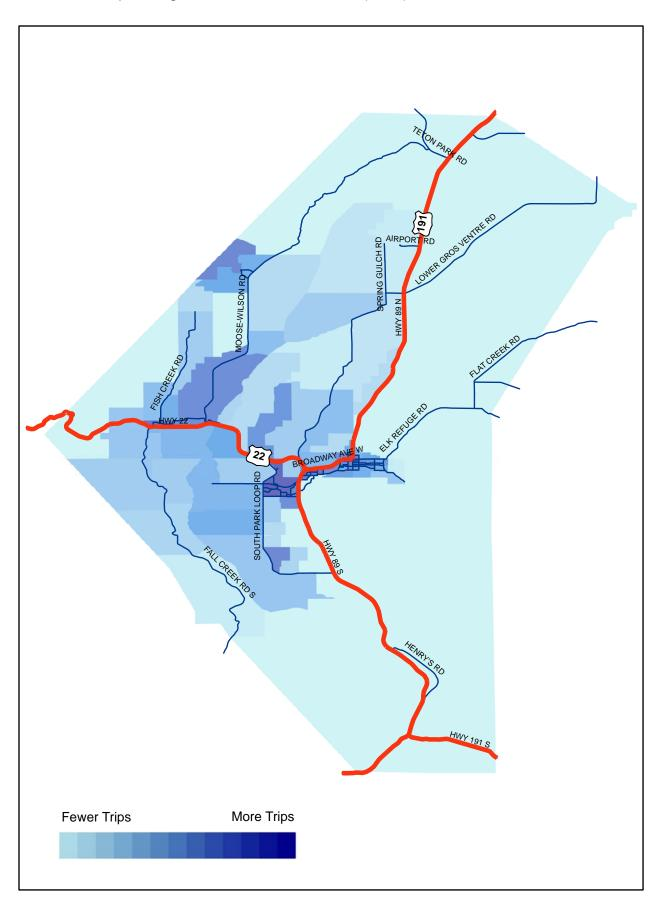


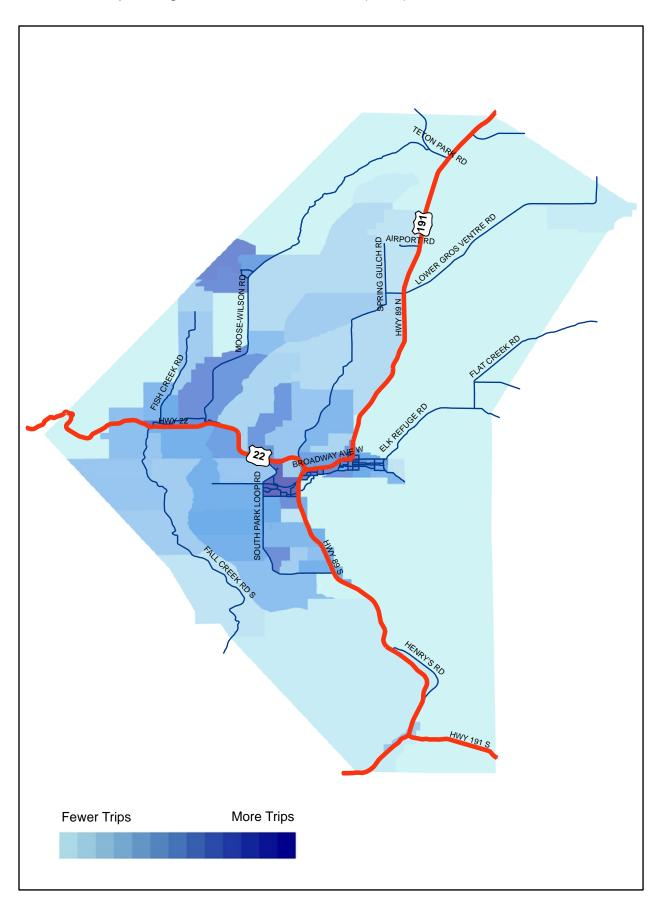
2016 Traffic Volumes with Tribal Trail Extension

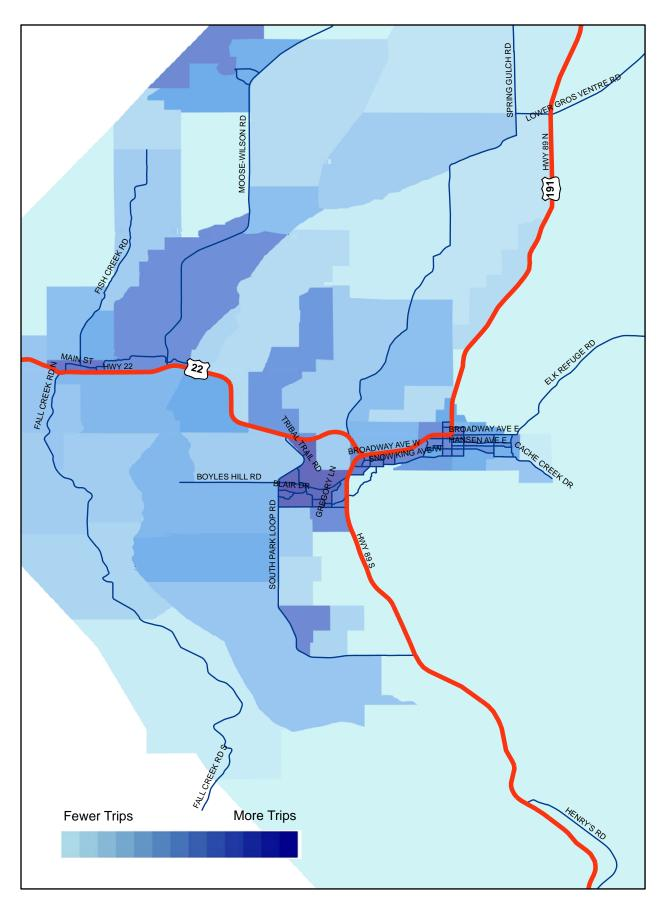


2040 Traffic Volumes with Tribal Trail Extension

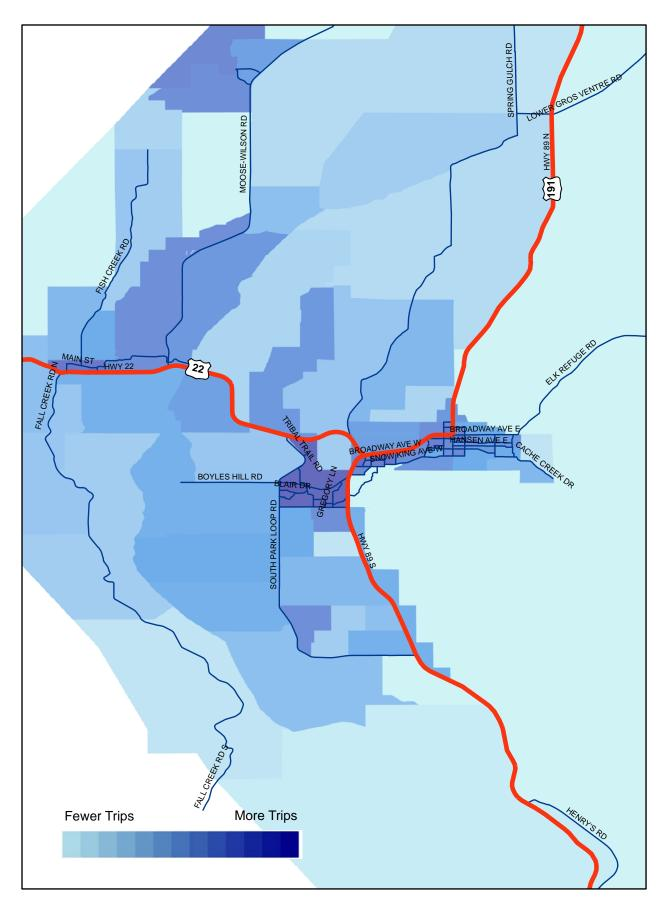








Location of trips using the Tribal Trail Extension (2040)



Attachment B Public Scoping Sign-in Sheets

Tribal Trail Connector Project Public Meeting #1 Teton County Library 125 Virginian Lane, Jackson, WY Thursday, May 30, 2019



	Name	Organization	Address & Email	Phone
	Mike Hapin		mike attal auntulice	640 8501,
	MAT FROM			
	nancy ayers		nhayers@qmail.com	703-477-9005
	KETHY 10 MPKINDS	ONCEAUED ONZER) asozkinsalhotmail.com	1107 452
	Ware Avers	36	NATURE 1950 @ Conne. Cm	703-304-7733
	Killein live		655 Lakote In.	2997-457
	ORUE SOLIOFIER	4712201)
	Dire Statker		2670 W. Danin Ln.	
	ROBIN CHRISTENSEL	ELV		307-413-6292
	Jes Hammen &		Bib. Hammed Davie scu	7078-5502
	What your,		Chuseas (. com	7
	DARREN BRUCHANN	START	OBRIGINANN @ JALKSON WY. GON	
ω	Crain Capante			

Tribal Trail Connector Project Public Meeting #1 Teton County Library 125 Virginian Lane, Jackson, WY Thursday, May 30, 2019

Tribal CONNECTOR

	Name	Organization	Address & Email	Phone
	THING SMITH	PEC	ugsnith @ williangsnith.com	N.G.
	Cody Cottion	JH News & Cinide	tound j knews and guide. com	
	TAY ElSER	PUAlic	relser 55@ quert.com	
	Mike Hornbuckle	Resident	mikehornbuckle agmailion	
	Donne Hombuckle	Resident	den nationbuckle agmail.com	
	Killy Halpon	Resident	Pih-pin Oder adl. (un	
	Wer Sindai	TOUR	toinclaice touration ion	
	Parts Koutman	W-7 1707	darin. Kanfmar Punya. G.	
	Baule Dotifice	WYDOT	bruce - deusle a who. gov	
	Safar Cest	Ros: Daut	Jatar Cabe Queil.con	
	DRIMPIN Beetze	3 element Me	drow tonal three elephoneuthe.com	
	Geoff Gottlight	RGC	geo Argothichoro cum lubal. com	
لکتر	Bob Peters	Rone	bobpetersih Ogmil. con	

Tribal Trail Connector Project Public Meeting #1

Public Meeting #1 Teton County Library 125 Virginian Lane, Jackson, WY Thursday, May 30, 2019



Name	Organization	Address & Email	
Holly Makey		PO Boy 133, Jackson we keyholly @ gmail, con 733-6500	б((
CAIL SHUPTRINE			
Jose Daniel		P.O. Box 6826 Jackson 83002	
Robbin Levy Momunsen		C	
I am torn			
Mercedes Huff		3415 N Pines Way Wilson mercedes. huff@ this. and	
Anne Schuler	c.	POBLY 97-201-02 A.SCHULS ROBRESMUN. mf	-
Jean Zamusnik	In conservetten alliance		(
Johony 2 + Fluren P.	TOT PW		
Till Gegater , 1		2	1
Ray Manshell		Formy & Wilson	
Un forsel			. 1
Elizabeth Coglowen Birnie		edcogbucn@qmail.com	
4			1

た Reed time & Mark Hrad Luluzz Bud Chathan LICENE Journey Toxanna tierson 511115 Vancy Ś さらて 2 めれてし Name A VORTON 12 130h 20 to JONSUN 4UND Pavell <u>N00</u> 100 TON USUS 6 Vorgensen 20 wesiden. Al side 7 Organization More Assoc. \$ box 219 2650 Cygnel Bux 3932 2755 RED HOWE R.D. Sizal 3945 Blair Drive po box 11592 leaven goze guian com 120. Bax 11 P.b. 150× 6347 ON2Waw 5302 753/675-0740 039 Latotal 2met PO Box 11658 PO Box 915 TOXANNO PIErson alivisira sciels 1 Address & Email 1-20 02 1 20 S lane Inchathamead. chul accono20 12700 orgensen afsuci 1 0063 margine massing & frail. Co 2008 low Annelovenelle gmzz. com tes.co. e quan 20220 310-993-74R5 Phone 307 2and 5

Tribal Trail Connector Project

Public Meeting #1 Teton County Library 125 Virginian Lane, Jackson, WY Thursday, May 30, 2019

riba CONNECTOR Irail



Tribal Trail Connector Project Public Meeting #1

Tupic Meeting #1 Teton County Library 125 Virginian Lane, Jackson, WY Thursday, May 30, 2019

Tribal CONNECTOR

	J Com		
	maanne pannerau	resident.	5 Michael Gamming
punicationer amac. cont	paninad janiceating	the Obmohry Neigh	-anice Sunner
		Ictor Science Shop	Lacid Schuld
		11	Jude Klim
	V	Roblic	Jetter Doone
859-5113-63B	27455 Rel Hours Ry	public	HURA K. Lun
	time	Electronet Consult	Maan Swith
		public	Pouna Simon
曾年33-4732	Mmoyer tetencounty wy, gov	JHFir/EMS	Mike Moyer
	caspenter. Lisal gina, 1. Lon	Stake holder	Lisa Carpenter
413-8522	YOU HAVE IT	STA42 Areld 22	Sent Leisen
	Skyler@yz consultants car	Y2 Consultants	Styles Helthfich
307 (483) 733-2997	melissa@yzconsultants.com	42 CONSULTINUS	Melissa Putu
Phone	Address & Email	Organization	Name

Tribal Trail Connector Project Public Meeting #1 Teton County Library 125 Virginian Lane, Jackson, WY Thursday, May 30, 2019

Triba CONNECTOR Irail

<u>E</u> 3 5 Erika Muxhaweck Jonsthan Schechter TON GAR 200 enno Phinis SUNKA ALAN Tecs Name キーキンチ Entre K F. 122 Bost Organization 3995 and meripher and 480 Trails e He ss KI schechteres Mailden 355 Se WHITEHOUSE DA Imrighto Invining 3019 Rangentiew D 3019 Rangeview Dr Jedrson Bac 330/Manan, wy have buildies on the Garril con 1505 Acce Address & Email なれて 5 83002 Ho low Dri 8000 P.O. L'A 83014 Pan a Box 7418 2014 N D N Con 307-734-2424 7837511-202 917-261-104) +33-868+ Phone

1	
1	
	2
	\mathbf{U}
	D
	5
	5
	\mathbf{n}
	Π.
	-
	꼰
	O
	ũ.
	ТÍ.
	mi.
1	~

Tribal Trail Connector Project Public Meeting #1 Teton County Library 125 Virginian Lane, Jackson, WY



Thursday, May 30, 2019			
Name	Organization	Address & Email	Phone
Lee & Moury Cutler			207 739-8629
PHIL STEVENSONI		690 LAKOTA LATE PHILSOTTCLG.COM	690-3503
060			
PETE JOR GONSEN		Jorgensenp? Qqmeil.com	307-413-6500
	P	- -	

ΨC

Attachment C Meeting Exhibits with Comments

BLAIR ELLINGWOOD LN BLAIR PL Road CL Townsh Town Of Ownersh S USGS 40 ft Contour asement ection BLAIR alculated BLAIR PL JOSEPHINE LOOP N 10ft Co AIN ŝ S ALLEN 9 JA AIAJA BNDY SOUTH PARK LOOP RD JA AIAJA MONTANA RD BOYLES HILL RD MADDOXDR R . 2 CO 180 Dear e c HAJON 0.6

